Dogger Bank Teesside Projects Second Community Update

17 May 2013



Meeting Agenda



- Introduction to Forewind
 - Previous actions
- Project Consents Split
- Converter Station Visual Impact
- Micrositing and Construction Area Reductions
- Environmental Surveys
- Stakeholder Engagement and Consultation
 - Community 1-2-1's
 - Final Statutory Consultation
 - Champions for Wind
- Next Steps
- Questions

Key Forewind Contacts



- Chris Nunn Onshore Environmental Impact Assessment Manager
- Andy Guyton Onshore Consent Manager
- Chris Gibbs Project Developer
- Fabio Spinato Electrical Systems Engineer

Introduction to Forewind and the Dogger Bank Wind Farm

Chris Gibbs – Onshore Project Developer 17 May 2013



Forewind – Who Are We?



A consortium of four major energy companies









About Forewind



 Forewind's mission is to deliver development consents for safe, viable offshore wind capacity.

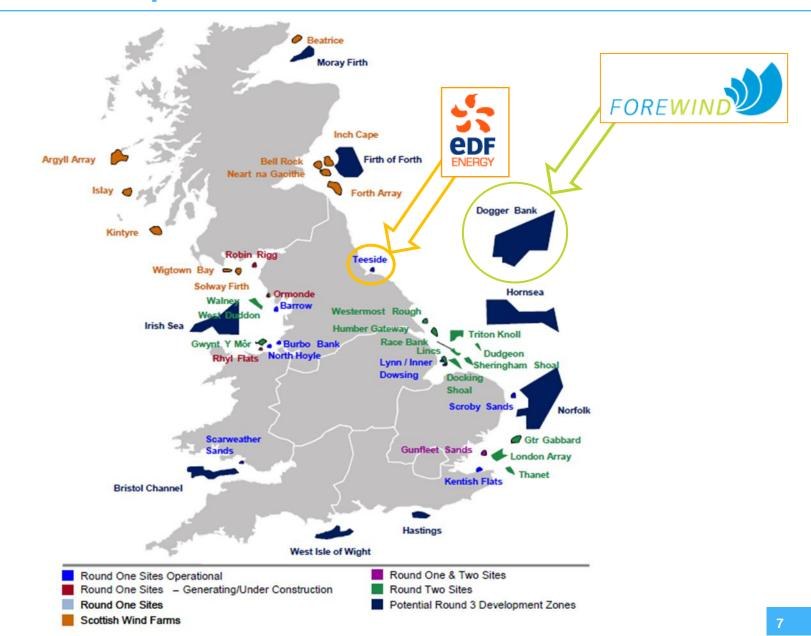




Forewind is developing Zone 3, one of the development concessions offered by The Crown Estate as part of its Round 3 Offshore Wind programme.

UK Offshore Wind Map

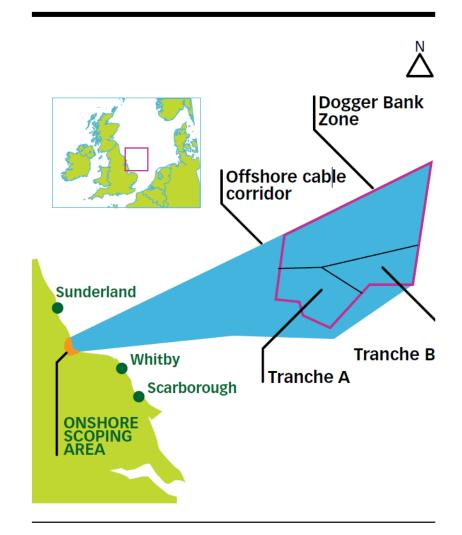




Dogger Bank Key Facts



- Capacity: Agreed target 9 GW.
- Area: 8,660km² (3,350 sq. miles); equivalent to size of North Yorkshire.
- Distance: 125-290 km (80-180 miles) from shore.
- Depth: 18-63 m (60-210 ft); c.4 GW in <30m water depth, c.8 GW in <35m water depth; shallow compared with other zones.
- Wind: High wind speeds of >10 m/s average wind speed across the zone.
- History: A "dogger" was a type of Dutch fishing boat that commonly worked in the North Sea in the seventeenth century.



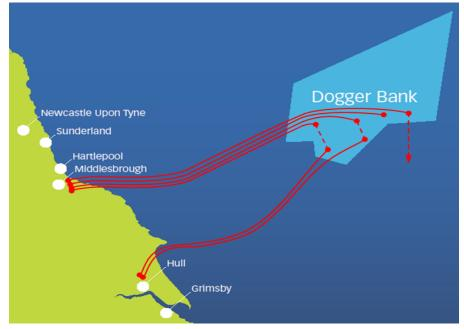
Dogger Bank Teesside (As consulted on for Phase 1 of statutory consultation)

Grid Connections



- Develop the Dogger Bank Zone in four tranches (or four phases).
- Each tranche up to three projects, each with a generating capacity of up to 1.2GW.
- Each project will require its own connection to the National Grid.
- 2 Projects connecting into existing Creyke Beck onshore substation near Cottingham in the East Riding of Yorkshire.
- 4 Projects connecting into Teesside, 2 connecting into existing Lackenby onshore substation

Connection point	Connection date				
A – Creyke Beck	Yorkshire	Apr 2016			
A – Lackenby	Teesside	Apr 2017			
B – Lackenby	Teesside	Apr 2018			
B – Creyke Beck	Yorkshire	Apr 2019			
C – To be confirmed	Teesside	Apr 2019			
D – To be confirmed	Teesside	Apr 2020			



Forewind has secured grid connection points for 6 GW of capacity.

Previous Actions



- "Forewind to organise PEI1 consultation materials to be sent to Guisborough Library"
 - Guisborough library received a copy of the documents and now receives copies of our newsletter when a new edition is published
- Members of the previous community update highlighted a new Northumbrian Water sewer to go in around our landfall between Redcar and Marske-by-the-Sea.
 - Forewind followed up on the advice and have now amended the onshore cable route to allow for Northumbrian Water's planned infrastructure
- Members of the previous community update requested information on electro-magnetic fields
 - Forewind supplied a factsheet in the previous minutes from Energy Networks Association, at the web address <u>www.energynetworks.org/electricity/she/emfs.html</u>
 - Forewind are currently producing an additional advice note on EMF for High Voltage Direct
 Current that can be distributed when it is finalised

Project Consents Split

Chris Gibbs – Onshore Project Developer 17 May 2013



Consenting timetable



- Each Dogger Bank project is a Nationally Significant Infrastructure Project (NSIP).
- The Planning Inspectorate

 Development Consent Order (DCO) applications include onshore and offshore aspects.



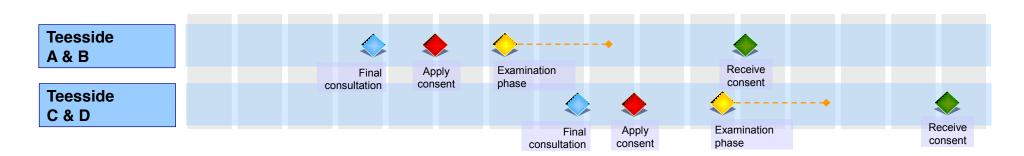
Examined by The Planning Inspectorate.

 Determined by the relevant Secretary of State, currently Department of Energy & Climate Change (DECC).

Ed Davey, Secretary of State for Energy & Climate Change

Stakeholder consultation, key element of development process.

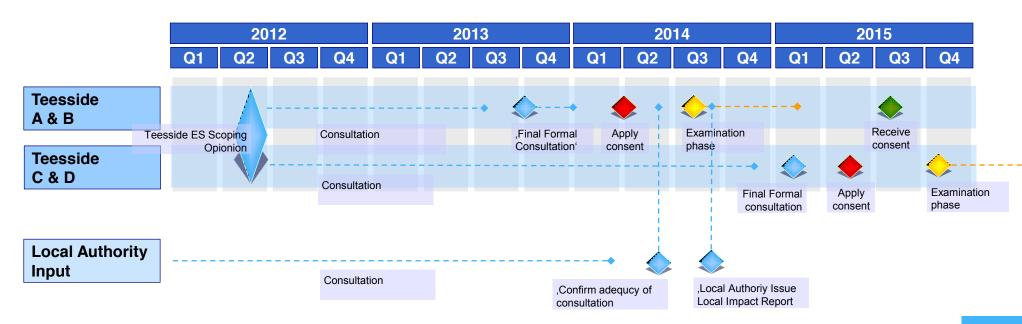
2013			2014			2015			2016						
Q1	Q2	Q3	Q4	Q1	Q2	Q3	Q4	Q1	Q2	Q3	Q4	Q1	Q2	Q3	Q4



Consenting timetable



- Initially 4 Projects, applied for by way of 1 4 applications
- December 2012 confirmed 4 Teesside projects split into 2 applications
- In producing 2 separate applications 2 separate statutory consultations will be carried out, approximately one year after the other.
- For completeness in splitting the consents may need to issue updates to Statements of Community Consultation
- Given the close proximity and the overlap in the onshore survey areas, wherever possible consult on all four projects together.



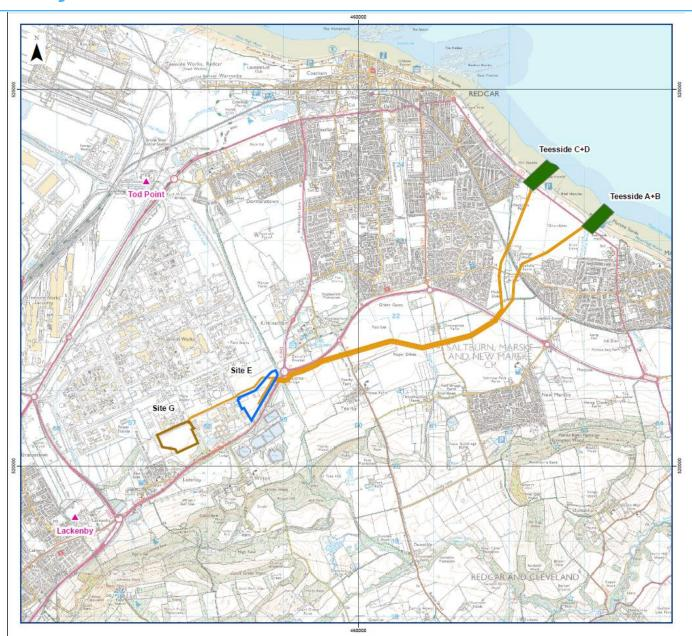
Micrositing and Construction Area Reductions

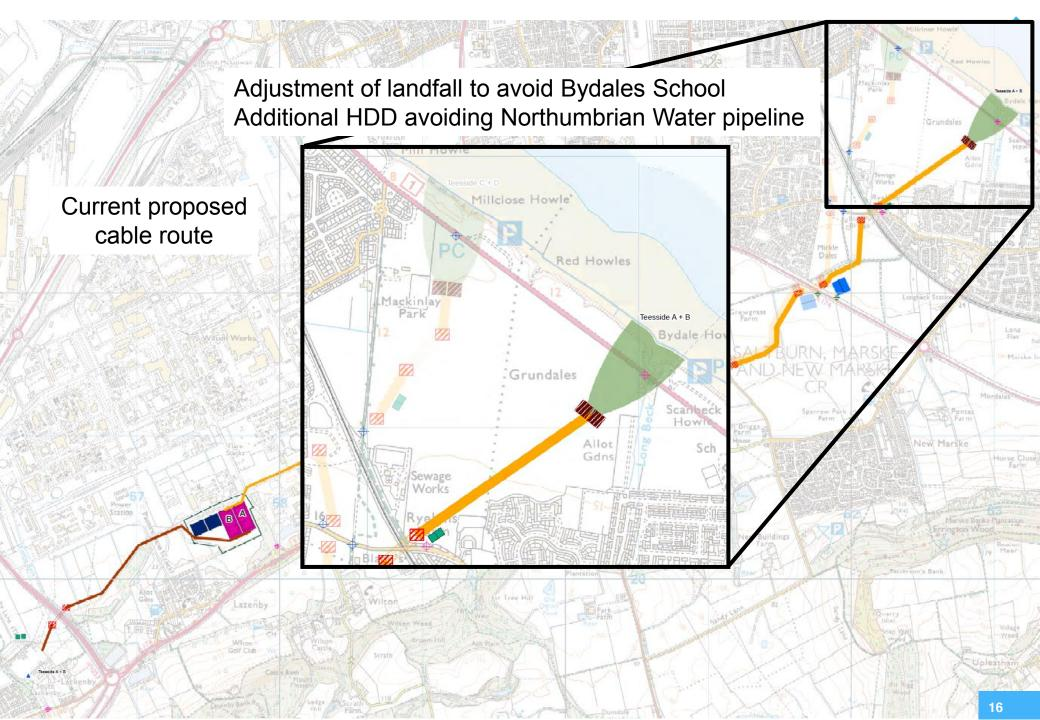
Chris Nunn - Onshore Environmental Impact Assessment Manager 17 May 2013

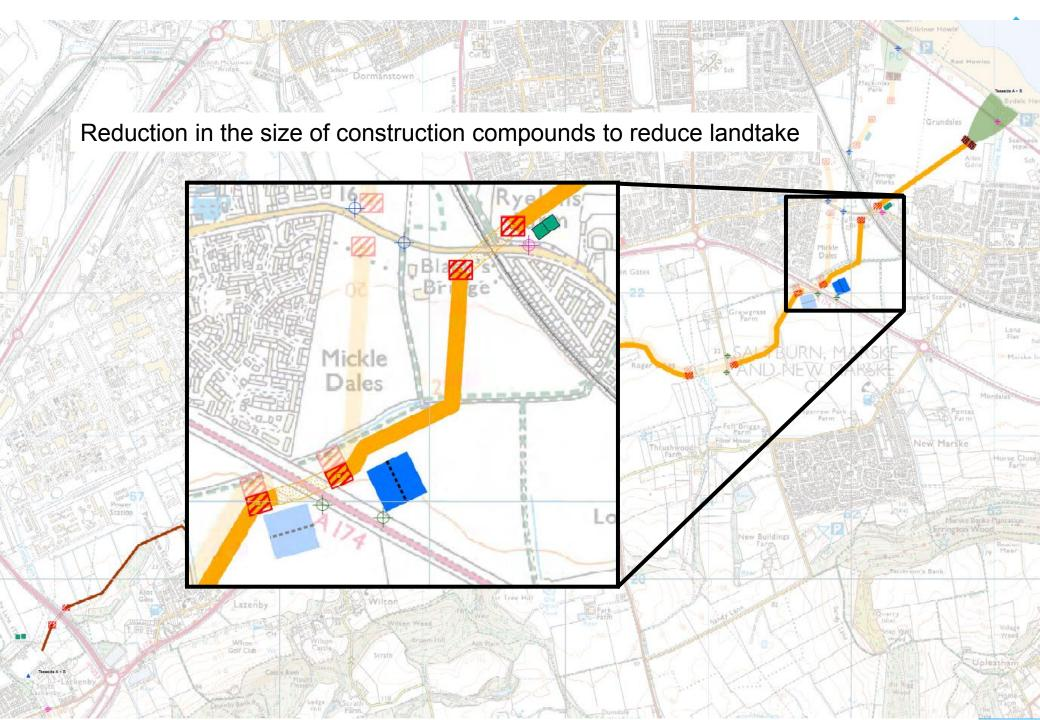


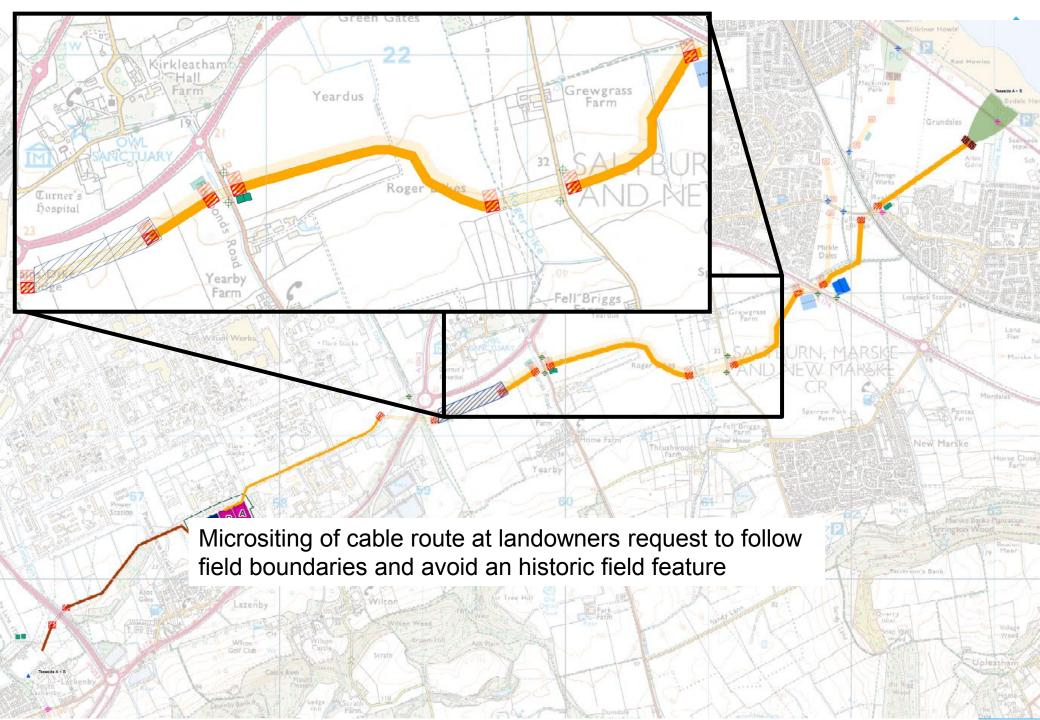
Teesside Project Infrastructure – Previous

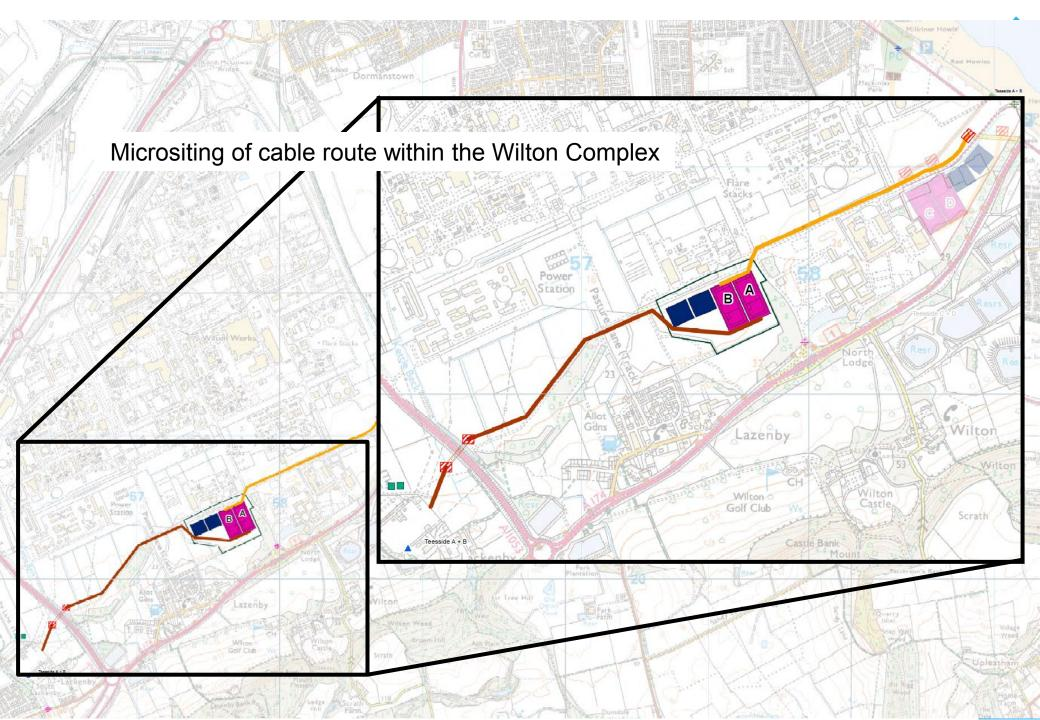












Cable Route Widths



- Forewind have reduced the total area of land take that the project will require during the construction phase of the project.
- The pictures below are from the installation of the underground section of the third Yorkshire Line



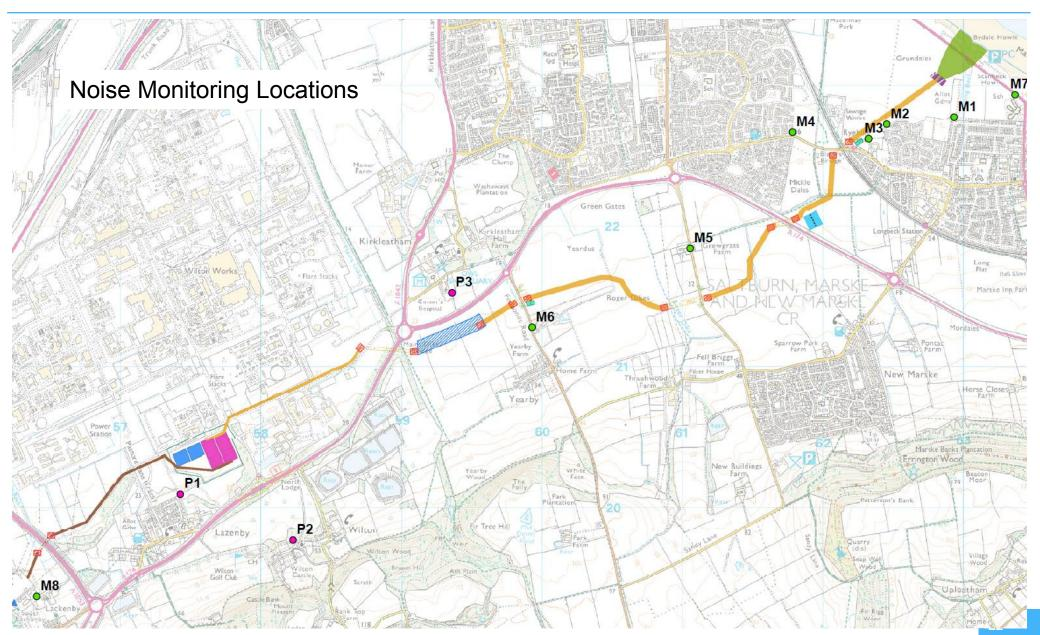
Environmental Surveys

Chris Nunn - Onshore Environmental Impact Assessment Manager 17 May 2013



Environmental Work





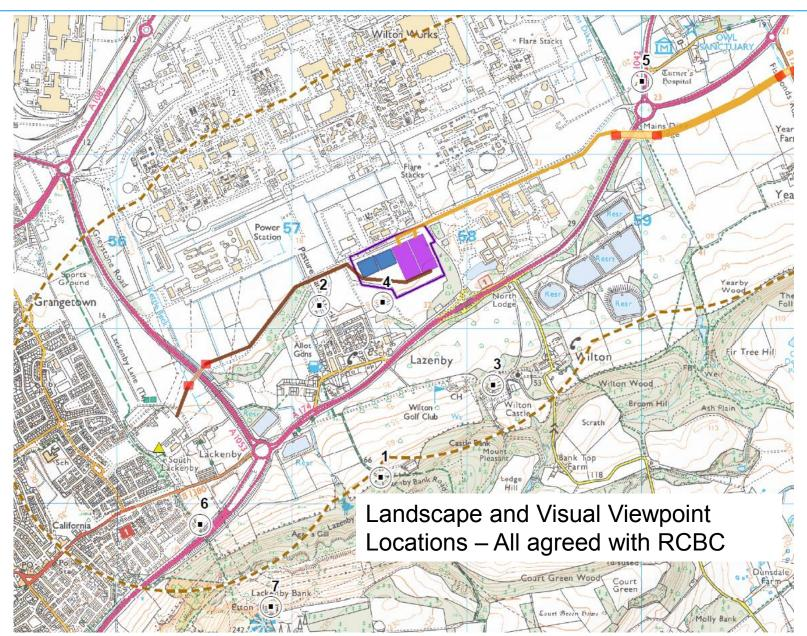
Converter Stations - Visual Impact

Chris Nunn - Onshore Environmental Impact Assessment Manager 17 May 2013



Viewpoint Locations





Eston Nab Viewpoint







Edge of Lazenby Viewpoint







Southeast of Kirkleatham Viewpoint







Stakeholder Engagement and Consultation

Chris Gibbs – Project Developer 17 May 2013



Consultation



- Stakeholder consultation is a key element of the <u>pre-application</u> process
- Phase 1 of statutory consultation was from 24th May to the 27th June 2012
- Phase 2 will be in Autumn of 2013
- In between statutory consultation periods, Forewind consult certain stakeholders on specific issues e.g. siting the converter station
- Consultation strategy set out in the Stakeholder Engagement Plan, Fisheries Liaison Plan and Statement of Community Consultation (SoCC)
- All consultation will be documented in the Consultation Report





Teesside 1-2-1s



- On May 17 (today) and 18, Forewind are holding 1-2-1 meetings with members of the public to go
 over any concerns they have and outline the project so far.
- Venues are Zetland Methodist Church, Hall Ings Primary School and Lazenby Village Hall
- The events were advertised in Dogger Bank News Edition 4 (sent to all postal addresses within 500m of the route, including all of Lazenby).
- Further advertising was done in the Northern Echo, Darlington & Stockton Times, Eston Ward Councillors website and Offshorewind.biz website.

Consultation

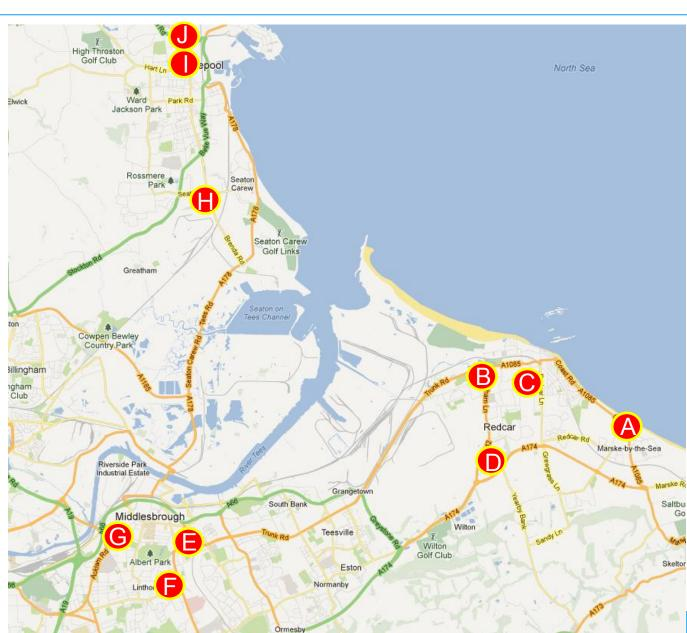


- Forewind are planning to hold the final statutory consultation for Dogger Bank Teesside in Q4 of 2013
 - Public Exhibitions
 - Held in and around Redcar
 - Invitations to public exhibitions will be sent as well as advertised in the Dogger Bank newsletter
 - Meetings with statutory authorities
 - Redcar and Cleveland Borough Council
 - Natural England, Environment Agency, etc.
- Still meeting with RCBC to update them on the project and what has been done so far

Champions for Wind

FOREWIND

- The teachers from each of the school are currently working together on their curriculum material and have begun introducing it into the classrooms.
- The Teesside programme will be extended by 1 year, allowing another 10 teachers to apply to become "Champions"
- A Bydales School
- **B** Ryehills School
- C Redcar & Cleveland College
- **D** Kirkleatham School
- **E** St Peters College of Math and Computing
- **F** Beech Grove Primary School
- **G** Beverley School
- **H** Hartlepool Pupil Referral Unit
- I Dyke House Sports and Technology College
- J St Hild's CoE VA School



Next Steps

Chris Gibbs – Project Developer 17 May 2013



Consenting Programme



- Q4 2010 Preliminary site selection work (offshore focused)
- Q4 2011 Q2 2012 Onshore and offshore surveys
- Q2 2012 Scoping report submitted
- Q2 2012 Phase 1 of statutory consultation
- Q2 2012 Q2 2013 Further surveys, preparation of EIA, non-statutory consultation
- Q4 2013 Phase 2 of statutory consultation (Draft EIA) for Projects A & B
- Q1 2014 Application submission to Planning Inspectorate for Projects A & B
- Q2 Q4 2014 Application examination for Projects A & B
- Q2 2015 Application Determined by SoS for Projects A & B
- Q4 2014 Phase 2 of statutory consultation (Draft EIA) for Projects C & D
- Q1 2015 Application submission to Planning Inspectorate for Projects C & D
- Q2 Q4 2015 Application examination for Projects C & D
- Q2 2016 Application Determined by SoS for Projects C & D

Thank you

Any Questions?

